GRANTS I NEW MEXICO

City of Grants Comprehensive Plan Update City Council Presentation

July 24, 2017



Architectural Research Consultants, Incorporated

Albuquerque, NM

505-842-1254

505-766-9269



Purpose of Comprehensive Plan

- Policy guide to decisions about the physical development of the community over the next 20-30 years, adopted by City Council
- Update of 2007 Comprehensive Plan, adding elements for water, hazards mitigation and recreation, trails & open space




Public Engagement in the Planning Process Steering Committee

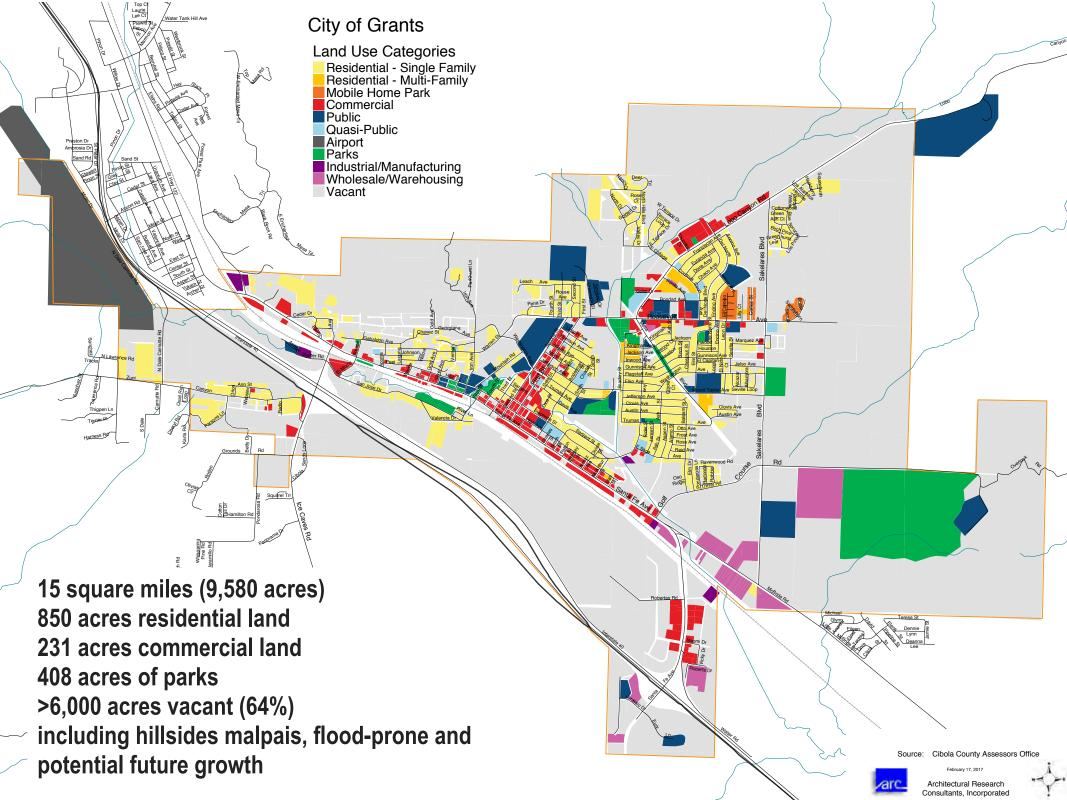
- Steering Committee discussions, review and guidance since October 2016 (5 meetings)
- Community survey (327 paper and online responses)
- Public meeting (May 24, 2017)
- Public hearing before City Council (tonight)

Laura Jaramillo, Grants City Manager Paul Peña, Grants Special Projects, Project Manager C. Britnie Burds, Grants Marketing Director Deniece Cornett, Grants Special Projects Mitzi Frank, Superintendent, El Malpais and El Morro National Monuments Ashley Gallegos, Grants Mainstreet Project Brandon Howe, Northwest New Mexico Council of Governments Mac Juarez, Continental Divide Electric Cooperative Larry Maynard, NMDOT District 6 Engineer **Richard Morgan Ronny Pines** Cydni Reynolds, City Councilor Valerie Taylor Alvin Whitehair, Cibola National Forest, Mount Taylor **District Ranger**

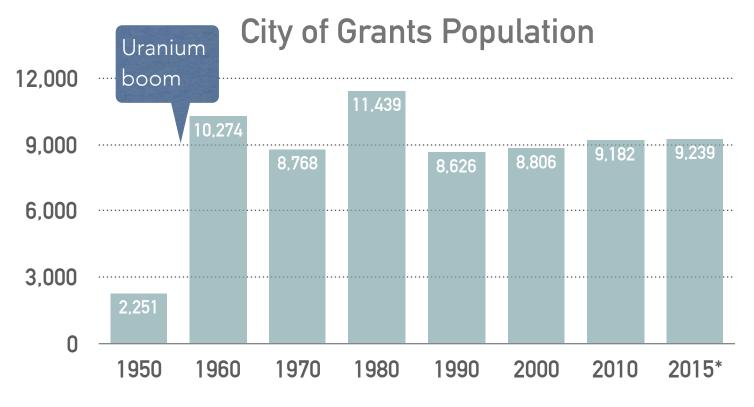
Eileen Yarborough, Executive Director, Cibola Communities Economic Development Foundation



Background and Drivers of Growth



City of Grants Population Since 1950



Source: US Census counts for 1950,1960, 1970, 1980, 1990, 2000, and 2010 and 2015 estimate.

Population Living in Households and in Group Quarters

Population Living in Households

	-			Change	Change 2000
	1990	2000	2010	1990-2000	- 2010
Cibola County	23,240	24,529	23,922	1,289	-607
Grants	8,432	8,353	8,451	-79	98
Milan	1,911	1,891	1,960	-20	69
Acoma Pueblo	2,590	2,774	3,011	184	237
Laguna Pueblo	3,731	3,769	3,949	38	180

Household Size

				Change	Change 2000
	1990	2000	2010	1990-2000	- 2010
Cibola County	3.19	2.95	2.70	-0.2	-0.2
Grants	2.85	2.61	2.54	-0.2	-0.1
Milan	3.14	2.81	2.70	-0.3	-0.1
Acoma Pueblo	4.27	4.04	3.75	-0.2	-0.3
Laguna Pueblo	3.55	3.53	3.33	0.0	-0.2

Household population decline in County, some growth in Grants

Population Living in Group Quarters

				Change	Change 2000
	1990	2000	2010	1990-2000	- 2010
Cibola County	554	1.066	3.291	512	2,225
Grants	194	453	731	259	278
Milan	0	0	1,285	0	1,285
Acoma Pueblo	0	0	0	0	0
Laguna Pueblo	0	0	94	0	94

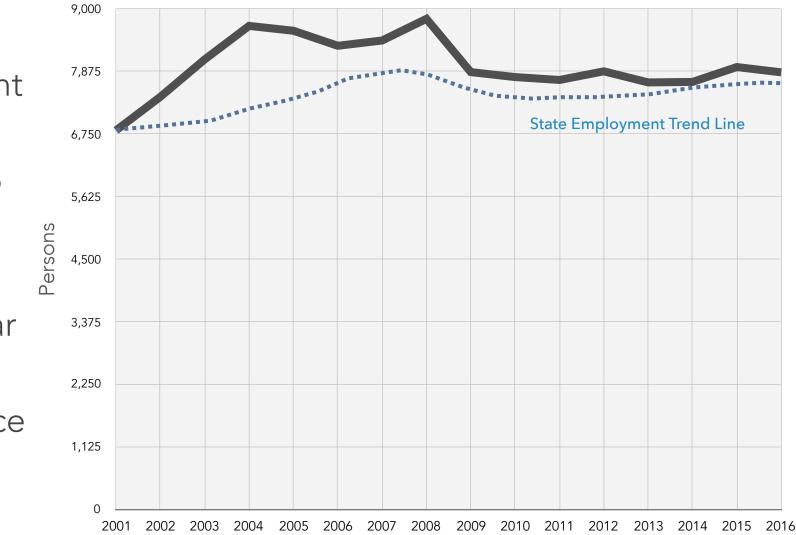
Prison population growth

Sources: U.S. Census 1990, 2000 and 2010 Counts.

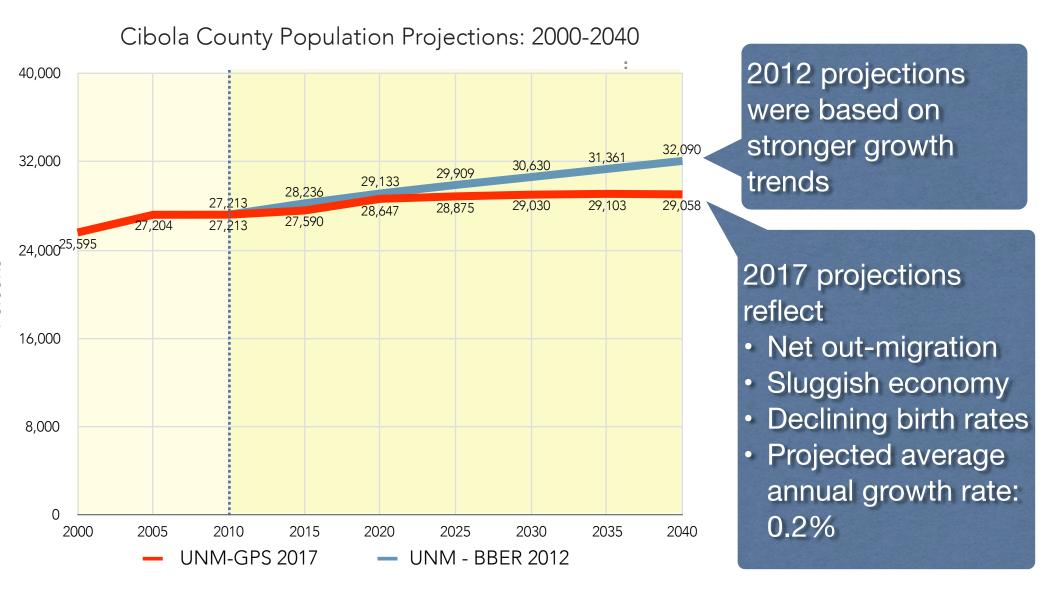
Economic Factors

Cibola County Covered Employment: 2001 to 2016

County employment steady but not back to 2008 preersons recession level, similar to NM's performance

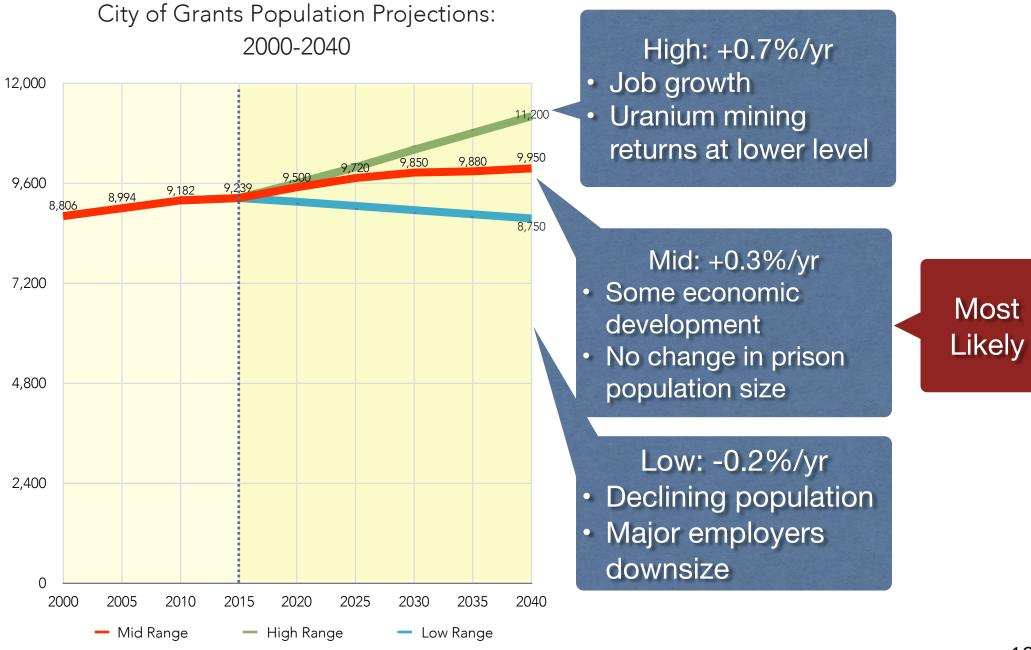


Cibola County Population Projections



Sources: UNM- Geospatial Population Services, 2012 and February 2017

City of Grants Population Projections



Sources: U.S. Census Bureau 2000-2015 and ARC projections to 2040

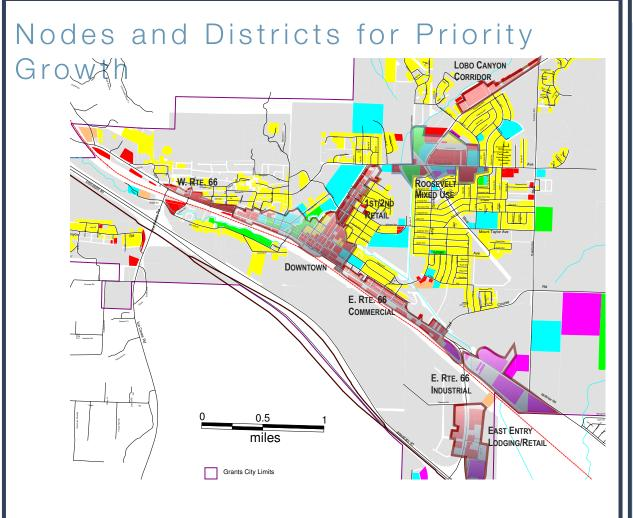
Implementation Plan



Land Use Actions

	Time Fra	ame			Action
Update land use	Short Term (1-2 Years)	Intermediate (3-5 Years)	Long Term (>5 Years)	Ongoing	
code and zoning	Land Us	se			
map	-				Amend Land Use Code and Zoning Map to implement provisions recommended in the updated Comprehensive Plan
Use incentives and enforcement to encourage	-				Develop incentives for improved upkeep of both residential and nonresidential properties, and reuse of vacant properties including strengthening the property maintenance code, increasing code enforcement, creating a land trust or vacancy tax, and continuing clean-up programs
property upkeep					Develop landscaping requirements for low water-use landscapes, including appropriate species of trees, as an amendment to the Land Use Code
					Continue to condemn and demolish dilapidated structures as needed
Concentrate growth in Grants' districts and nodes					Consider increasing density/intensity of uses in the priority districts and nodes identified in the plan to support retail and services for local and regional residents, further develop amenities for travel and trade, promote outdoor recreational tourism and promote Grants as a retirement community
					Develop a city GIS system
					Implement subdivision review in the 3-mile extraterritorial area surrounding the city

Land Use Actions



Recommended Code Amendments

- Special use zone revamp and reduce to allowed uses should be expanded in the special use zone, and some areas zoned for special use should be rezoned to either current zones or new zones. For example, mobile home parks could be its own new zone district
- Home-based business conditional use permits review when operations change, otherwise, review only for renewal every two years or longer
- Create a downtown zone district that allows mixed use and multi-family, does not permit new drive-through restaurants or other heavily autodependent uses, requires windows and primary entries facing R.O.W., lowers parking requirements, and allows full lot coverage (described further in the MRA master plan)
- Add cannabis dispensary and cannabis production as uses in the land use code, classify them as conditional uses, create use standards, and allow these uses in only certain zones

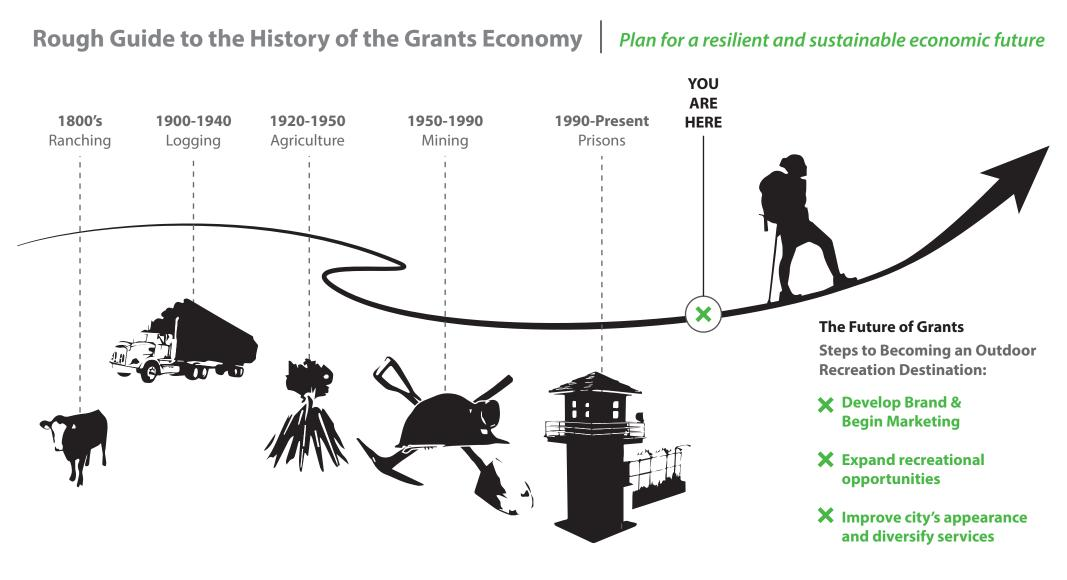
Economic Development Actions

	Time F	Time Frame			Action
	Short Term (1-2 Years)	Intermediate (3-5 Years)	Long Term (>5 Years)	Ongoing	Action
Share the vision,	Econo	mic Deve	lopmer	nt	
explain the plan					Conduct a public workshop convened by City Council to discuss the vision and steps involved in becoming an outdoor recreation destination, and secure community buy-in. Work with local media to broadcast an informational series on the initiative and to cover the workshop.
Define your image					Conduct a Grants branding effort to secure community buy-in for outdoor recreation promotion, and to develop a Grants logo and promotional material for marketing purposes
Get the word out					Develop and deploy a branded marketing campaign to promote the city as an outdoor recreation destination. A sub-branch of this campaign should promote the city as a retirement destination
Build your team					Work with Continental Divide Trail Coalition to develop branded wayfinding signage in downtown Grants
Make Grants					Identify a location for a permanent welcoming station and begin developing plans
welcomingDiversify market					Evaluate the business licensing process to identify opportunities to create incentives for pop-up businesses downtown

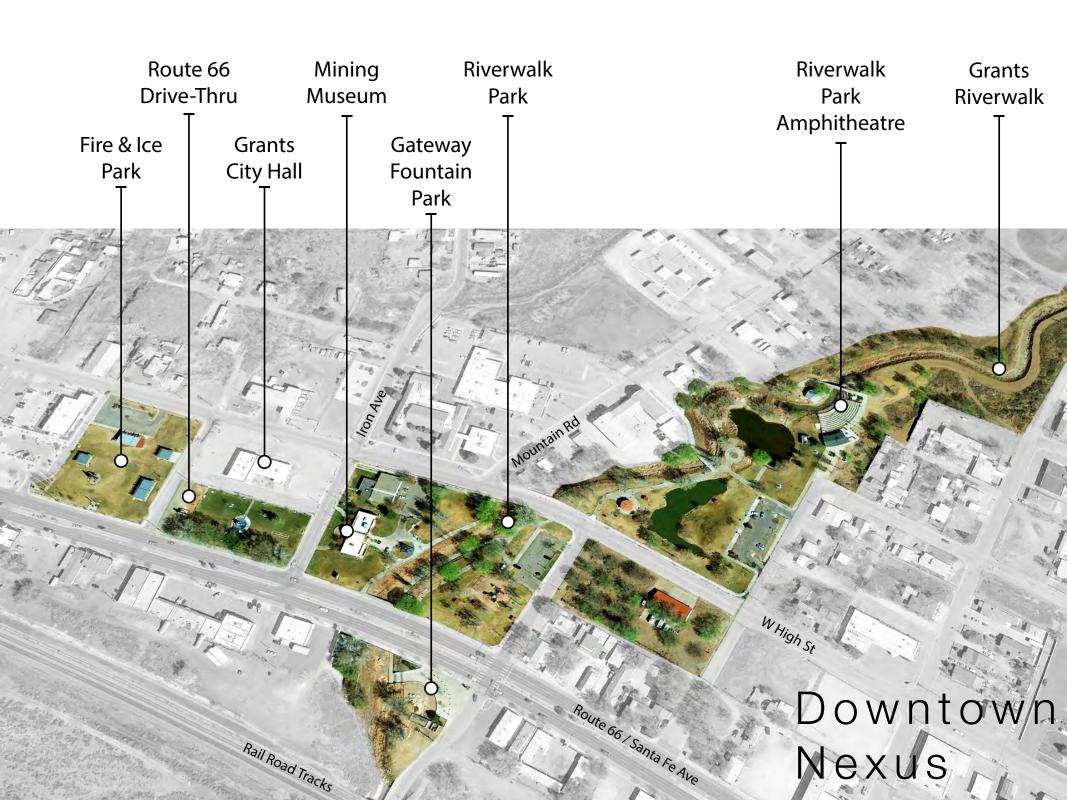
Economic Development Actions

	Time Fra	ame			Action
Expand rateil	Short Term (1-2 Years)	Intermediate (3-5 Years)	Long Term (>5 Years)	Ongoing	
Expand retail options					Initiate "downtown pop-up days" by developing a schedule and working to ensure that is stays accurate, updated and highly visible to the public, and by developing additional attractions, activities and events around the downtown area on those days
Task force: expand recreational options					Lead the formation of a regional recreational development task force to promote the development of additional outdoor recreation opportunities and coordinate on current assets
Expanding					Conduct a study to identify additional outdoor recreational opportunities for development
Expanding recreational businesses					Contact established recreational touring businesses and invite them to establish a private touring business in Grants, possibly as a satellite to existing touring businesses elsewhere
Expanding					Conduct a feasibility study of developing a "bike library" based at the New Mexico Mining Museum, visitors center or other central location
recreational opportunity					Develop an annual report on the Mining Museum, including visitorship, popularity of exhibits, and potential for growth. Identify steps to improve this important asset that can help anchor or complement outdoor recreational tourism.

Economic Development Eras



Each era has continuity to the next eras and has left its legacy



Housing Actions

Encourage new housing, diversify housing

Consider stricter maintenance codes

Continue enforcing existing maintenance codes

Educate public about importance of maintenance

	Time Frame			Action				
	Short Term (1-2 Years)	Intermediate (3-5 Years)	Long Term (>5 Years)	Ongoing				
	Housing	g						
er des					Encourage the development of new housing in the city, including mid-range, affordable housing and senior housing			
					Consider including additional restrictions to the property maintenance code to expand the ability of city officials to manage property maintenance			
ing ance					Continue supporting the city code enforcement department to consistently enforce the city maintenance code			
					Develop a task force to conduct public education and outreach efforts to improve civic pride and build understanding of the interconnectivity of property maintenance and economic development			

Recreation, Trails and Open Space Actions

Create parks action	Time Fra	me			Action
plan and updated		ntermediate (3-5 Years)	Long Term (>5 Years)	Ongoing	
annually	Recreation	on, Trai	Is and (Open S	pace
Build "missing link"					Develop an annual parks action plan that addresses maintenance schedules and phased capital improvements, considering recommendations in the comprehensive plan, including ADA compliance, adding and replacing amenities, and building a splash pad
sidewalks and trails					Build "missing link" sidewalks and trails within and around parks and between parks and schools, key city facilities and shopping areas, and plant trees where feasible (cross-link to Transportation)
Poll the public on					Conduct periodic public meetings or user surveys for input about desired parks features and about existing features that are no longer favored
what residents want					Extend the Legacy Trail to the Future Foundations Family Center and beyond
Develop in-town bike park or pump track					Develop a pump track or bike park on suitable land either in the city open space next to the golf course or on available private property made available by a property owner
CDT and Zuni Mt. Trails					Designate formalized routes to the Continental Divide Trail and develop wayfinding signage from downtown Grants to the trailheads
routes, wayfinding and					Advocate for building Zuni Mountain trails, Horace Mesa and "G" Mesa trails, and other regional trails
trail-building					19

Recreation, Trails and Open Space Actions, continued

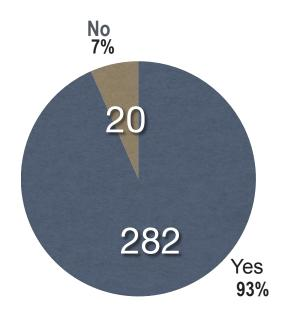
Develop in-town or	Time F	rame			Action
close-by "purpose-	Short Term (1-2 Years)	Intermediate (3-5 Years)	Long Term (>5 Years)	Ongoing	
built" bike trail Work with regional					Select at least one trail in the Zuni Mountain trails system, Horace Mesa or "G" Mesa, to be a "purpose- built" trail that has banked turns, berms, and dips for competitive mountain biking. Design the trail with help from the National Park Service Rivers, Trails, and Conservation Assistance Program.
partners on trails and other outdoor rec.					Continue to work with regional partners to design, develop and promote trails and other outdoor recreational facilities
					Advocate for improving road bike facilities along NM 53 and other routes, such as a maintained shoulder signed for bicycles
Map, advertise and improve facilities for					Create a map for and advertise all-terrain vehicle and other recreational motorized vehicle routes in and around Grants
ATV, motorized					

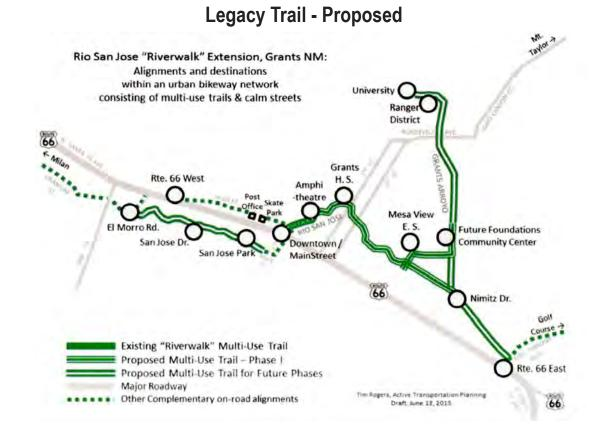
vehicle and road bike

use

Public Support for Trails and Open Space

Community Survey Results: Do you support Grants becoming a destination for outdoor recreational activities?



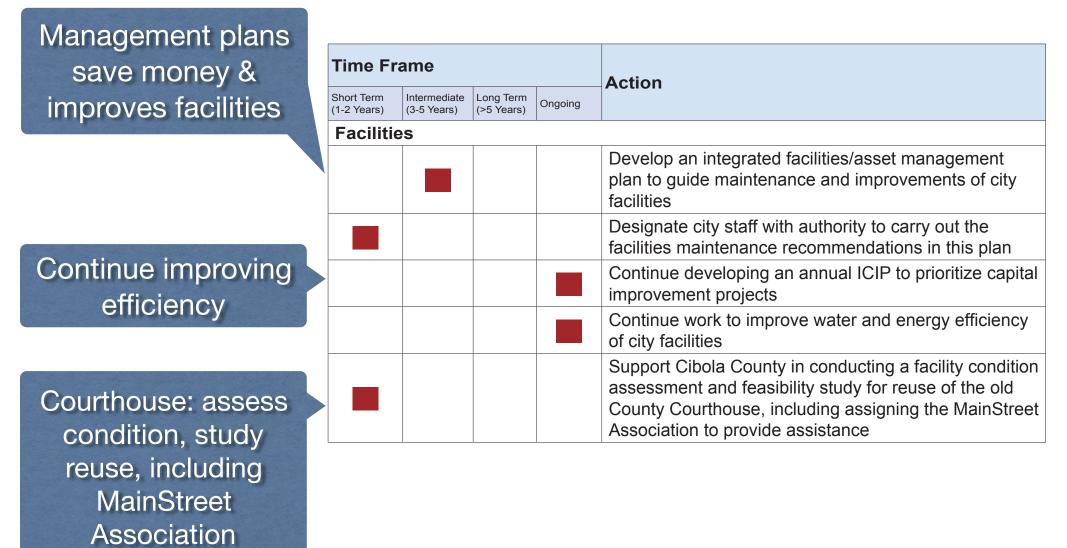




Utilities and Water Actions

Implement water and	Time Fr	ame			Action
electricity efficiency	Short Term (1-2 Years)	Intermediate (3-5 Years)	Long Term (>5 Years)	Ongoing	
	Utilities	į	1		
improvements					Implement water and electricity efficiency Make improvements recommended by the Siemens Engineering efficiency project
New wastewater					Complete the new waste water treatment plant
treatment plant Develop long-range					Develop a long-range utilities plan, including replacement of old, leaking water and sewer lines, a rate study to ensure enterprise fund adequacy and encourage water conservation and GIS mapping of
utilities plan					systems
Work with providers of Broadband Internet					Work with internet providers, offering incentives as appropriate, to develop a broadband fiber optic network serving the entire community of Grants
					Improve recycling opportunities, including at least two stations and consideration of curb-side pick-up service
Improve recycling	Time Fra	ame			Action
	Short Term (1-2 Years)	Intermediate (3-5 Years)	Long Term (>5 Years)	Ongoing	
Update 10 yr water plan	Water	1	1	1	
Update 40-yr. water plan					Update 40-year water plan
					Develop and implement wellhead protection provisions
Develop drought					Develop a drought management plan
management plan					Participate in regional watershed restoration and salt cedar eradication programs

Facilities Actions



Transportation Actions

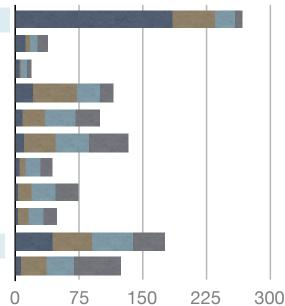
	Time Fra	Time Frame			Action	
	Short Term (1-2 Years)	Intermediate (3-5 Years)	Long Term (>5 Years)	Ongoing		
Use priority scoring	Transpo	ortation				
to select streets for reconstruction					Continue the program to annually reconstruct streets selected through priority scoring, considering traffic volume, coincident utilities replacement, and other factors	
Develop master street plan for					Construct "missing link" sidewalks in priority districts and nodes, and comply with ADA, especially where needed for the Continental Trail Divide route, Safe Routes to School and walking exercise loops	
undeveloped NE					Develop a master street plan in a radial grid pattern in undeveloped northeast Grants	
					Create on-street bicycle lanes and signed shared lanes	
Implement MRA					Implement Santa Fe Avenue street and sidewalk improvements recommended in the Metropolitan Redevelopment Area Master Plan	
Plan street improvements						

Public Support for Improving Streets and Sidewalks

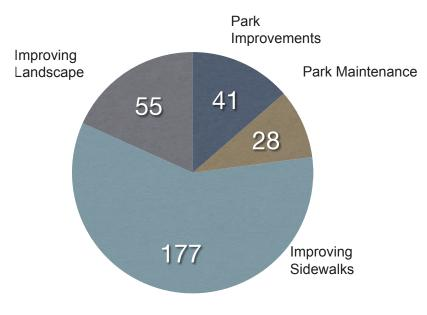
Community Survey Results: How important are the following items in terms of future development?

Improved streets and roads Public transportation New housing developments Broadband internet Sustainability & energy efficiency Homes, neighborhood character Historic preservation Parks & access to green spaces Cultural activities & entertainment New business developments Shopping & dining

3



Community Survey Results: Beautification Projects



Hazard Mitigation Actions

Coordinate local	Time F	rame			Action
efforts	Short Term (1-2 Years)	Intermediate (3-5 Years)	Long Term (>5 Years)	Ongoing	Action
	Hazar	d Mitigati	on		
Update County					Continue support and coordination with local
Hazards Plan					emergency response officials and volunteers to maintain and expand emergency response capacity
					Continue to support the periodic update of the Cibola County Hazards Mitigation Plan
Mitigate flooding					Seek funding and develop studies to mitigate flooding issues in the city, especially along 5th Street and George Hanosh Blvd.
Assess & mitigate					Conduct an assessment of hazards risk to city facilities and potential approaches to limiting risks and managing vulnerabilities
city facilities hazards risk					Establish water conservation goals and outreach plan for Grants residences and business to improve resiliency to drought

goals for homes and businesses

Comments and Questions -Thank you!





LANDSCAPE ARCHITECTS